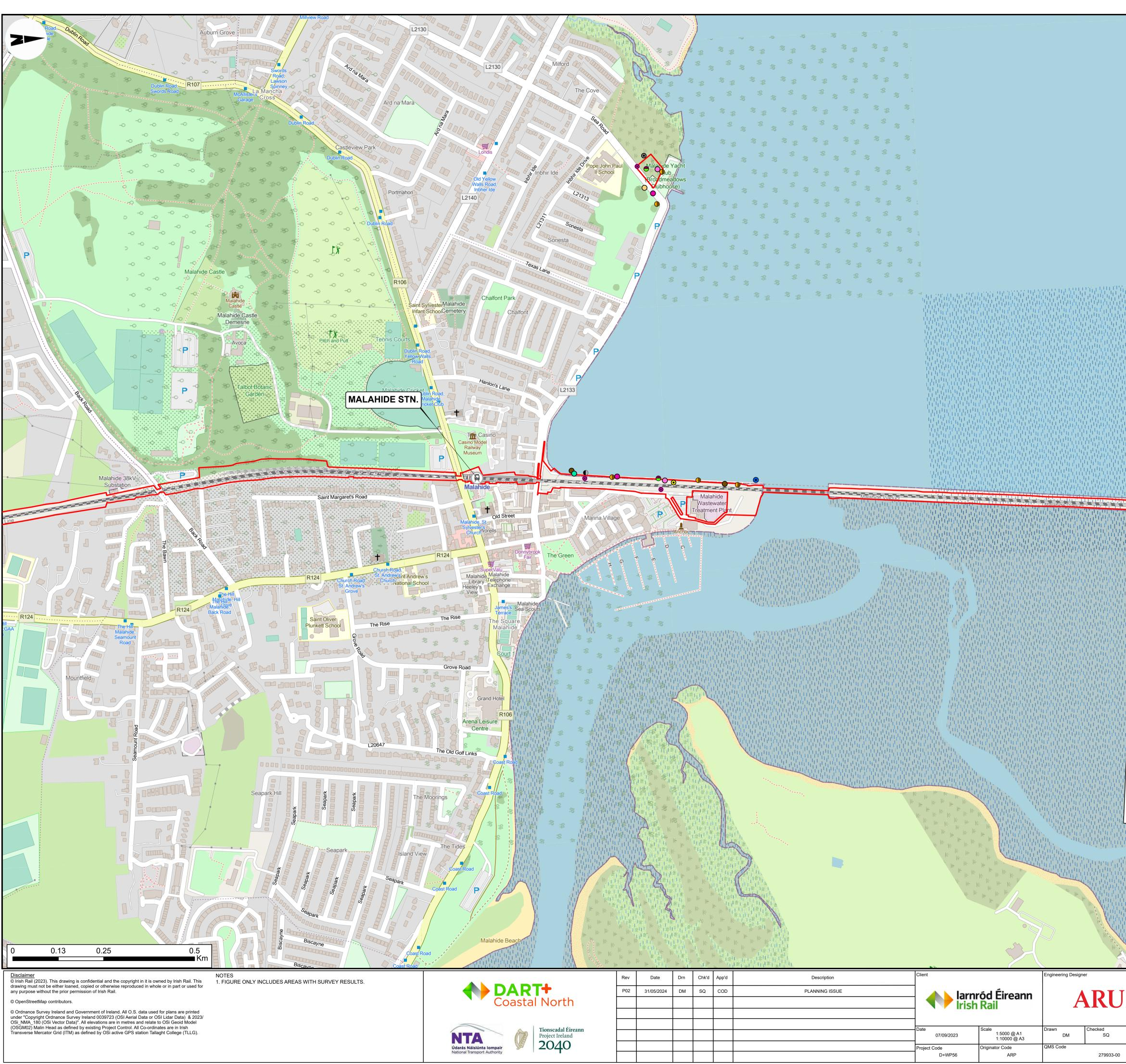
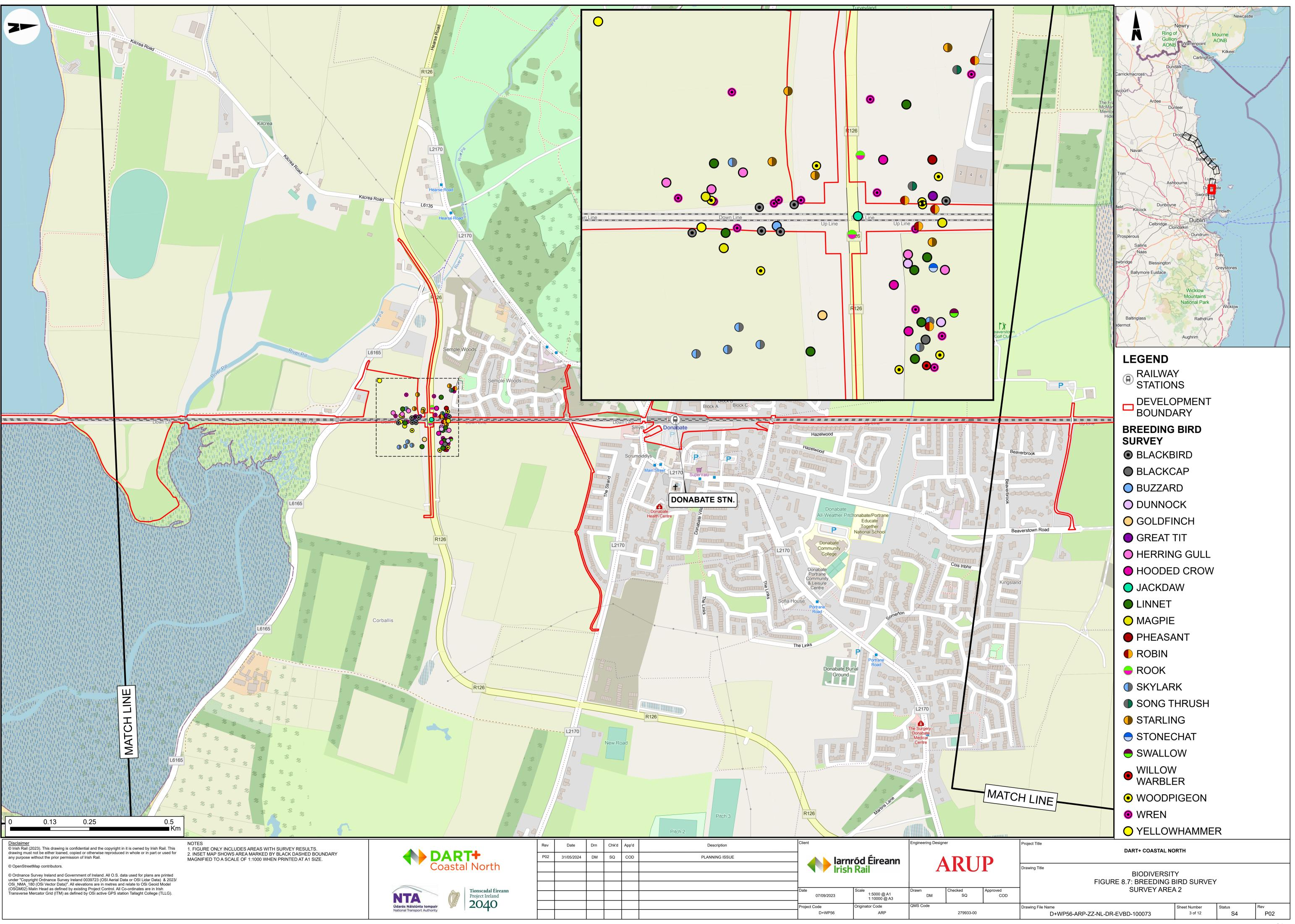


Drawing File Name	Sheet Number	Status	Rev
D+WP56-ARP-ZZ-NL-DR-EVBD-100071	1 of 12	S4	P02
	•		

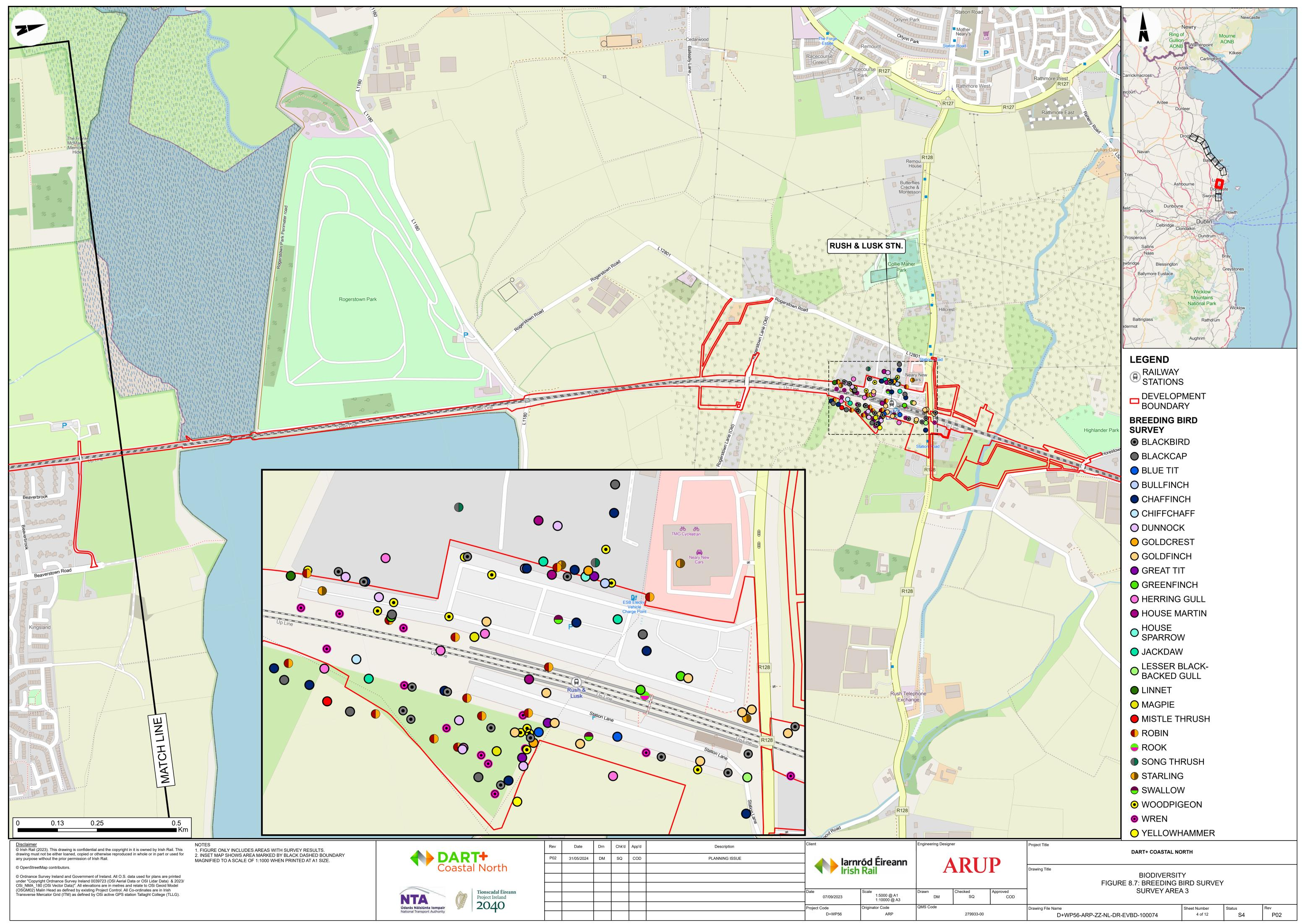


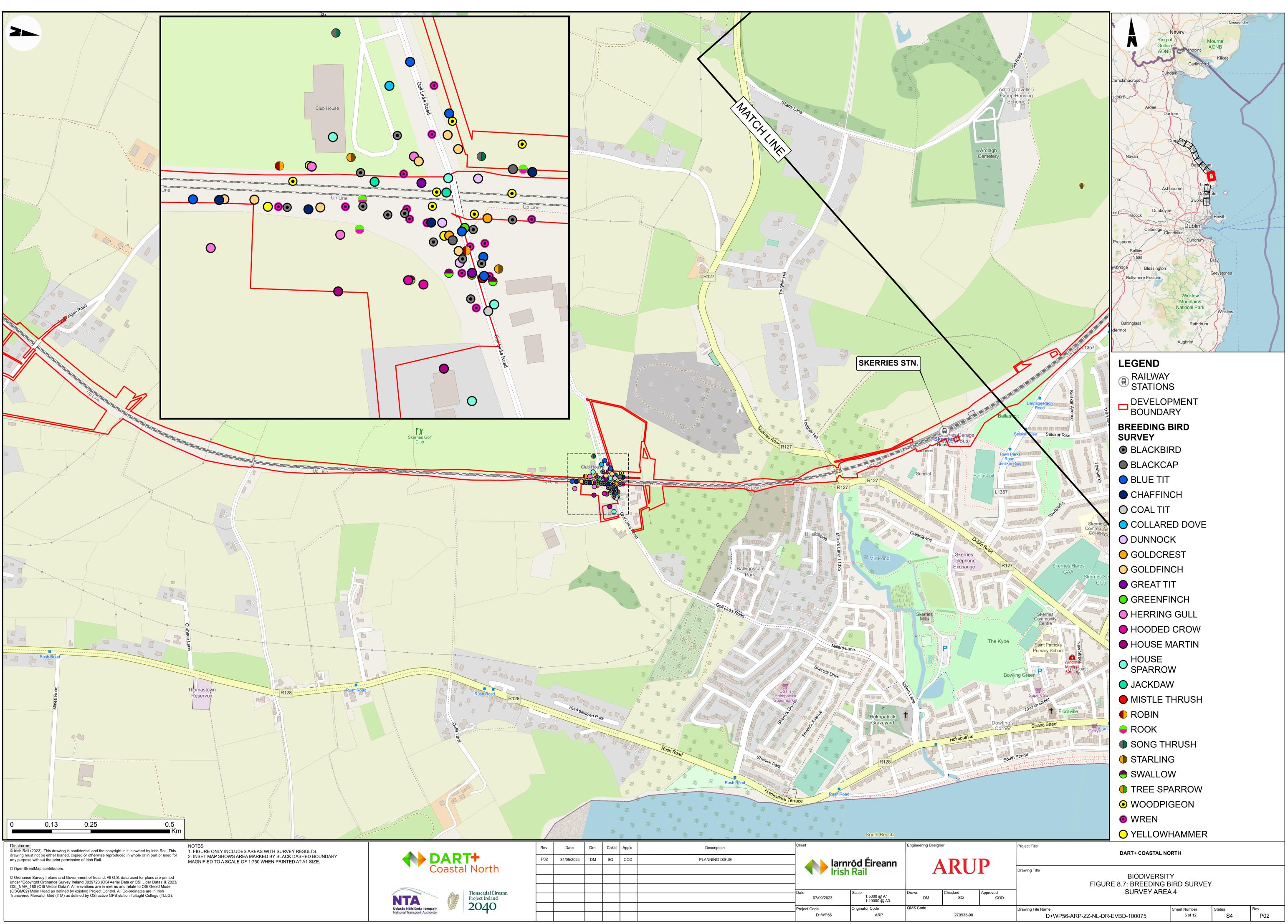


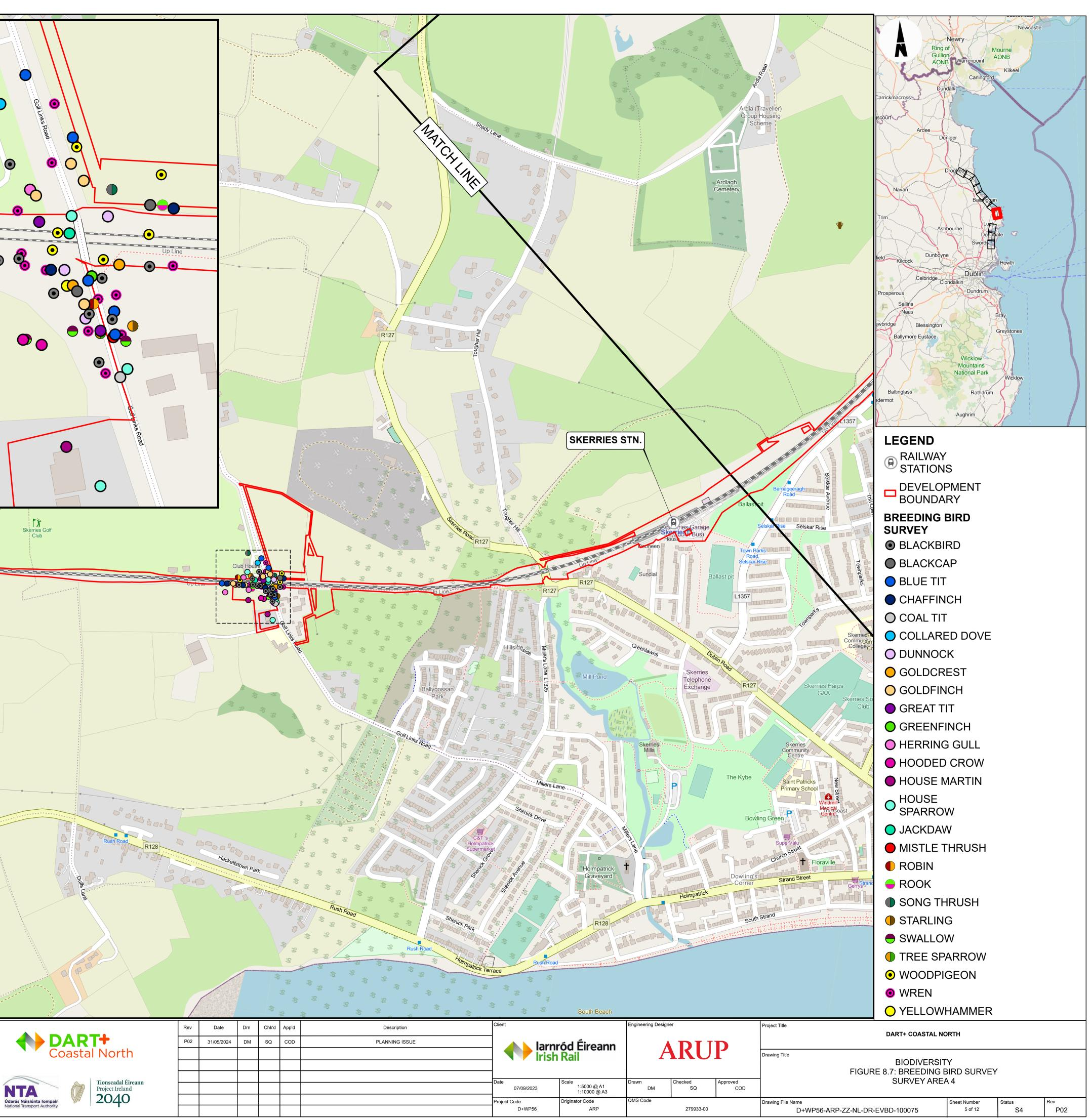
		Newcastle
		Newry Ring of Mourne Gullion AONB
		Gullion AONB Warrenpoint Kilkeel Carlingford
		Dundalk
		Iscourt
		Ardee Dunleer
		Drogped
		Navan Balterggan
		Trim Ashbourne Lusk
		Dohathate Sword
		field Kilcock Howth
		CelbridgeClondalkin Prosperous Dundrum
		Sallins Naas Bray
		Blessington Greystones
		Wicklow Mountains
		National Park Wicklow
		Baltinglass Rathdrum
		Aughrim
		LEGEND
		RAILWAY STATIONS
		BOUNDARY BREEDING BIRD
		SURVEY
1 - 1 - 1 - 1 - 1 - 1 - 1 - 1 - 1 - 1 -	**************************************	
		 CORMORANT GOLDFINCH
		HERRING GULL
		HOODED CROW
են ներ են են ներ Դեն են են են են են Դեն են ե	n 1 - 1 - 1 - 1 - 1 - 1 - 1 - 1 - 1 - 1	O JACKDAW
		MALLARD
		PIED WAGTAIL
		STARLING
MA		WOODPIGEONWREN
Image: Point of the second sec		
MATCH LINE		
3	Project Title	DART+ COASTAL NORTH
JP	Drawing Title	
Approved	FIGUR	BIODIVERSITY E 8.7: BREEDING BIRD SURVEY SURVEY AREA 1
COD		-EVBD-100072 2 of 12 S4 P02
	D+WP56-ARP-ZZ-NL-DR	2400-100012 04 FUZ

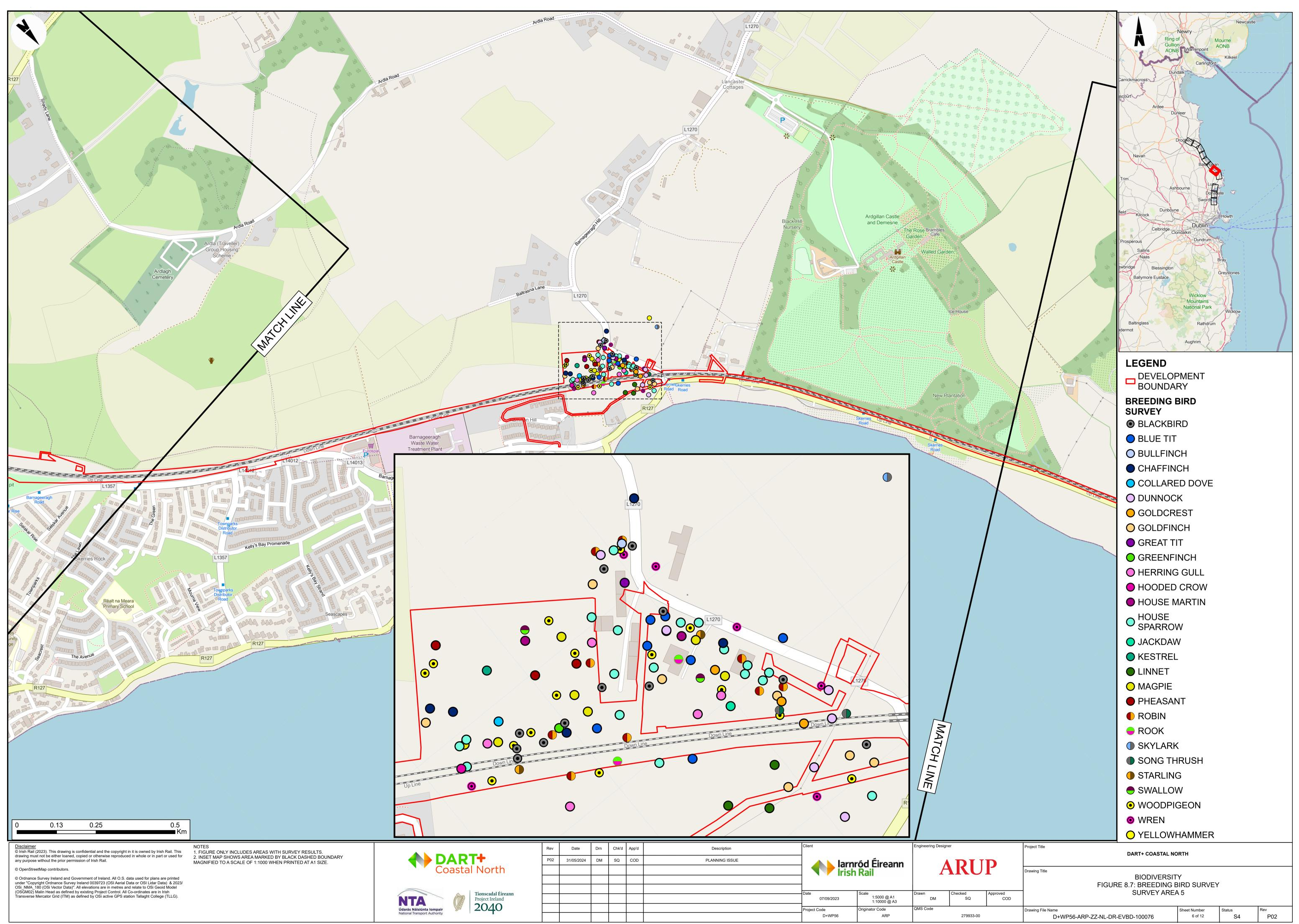


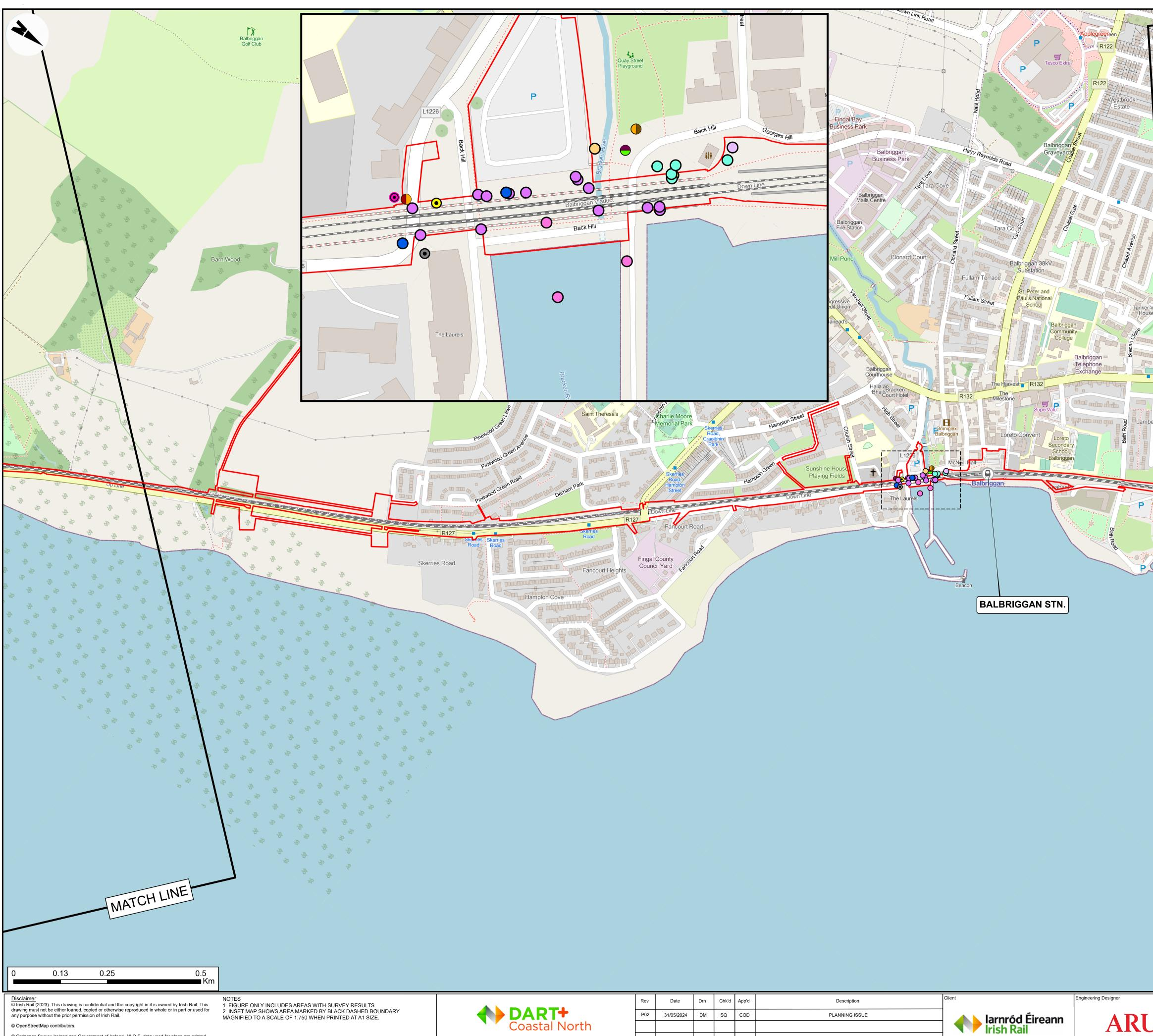












© Ordnance Survey Ireland and Government of Ireland. All O.S. data used for plans are printed under "Copyright Ordnance Survey Ireland 0039723 (OSI Aerial Data or OSI Lidar Data) & 2023/ OSi_NMA_180 (OSi Vector Data)". All elevations are in metres and relate to OSi Geoid Model (OSGM02) Malin Head as defined by existing Project Control. All Co-ordinates are in Irish Transverse Mercator Grid (ITM) as defined by OSi active GPS station Tallaght College (TLLG).



DART+ Coastal North	P02	31/05/2024	DM	SQ	COD	PLANNING ISSUE	🔺 📐 lar
Coastal North							lris
Tionscadal Éireann Project Ireland							Date 07/09/2023
lompair 90 2040							Project Code
uthority							D+WP56

ARU

DM

QMS Code

Checked

Scale

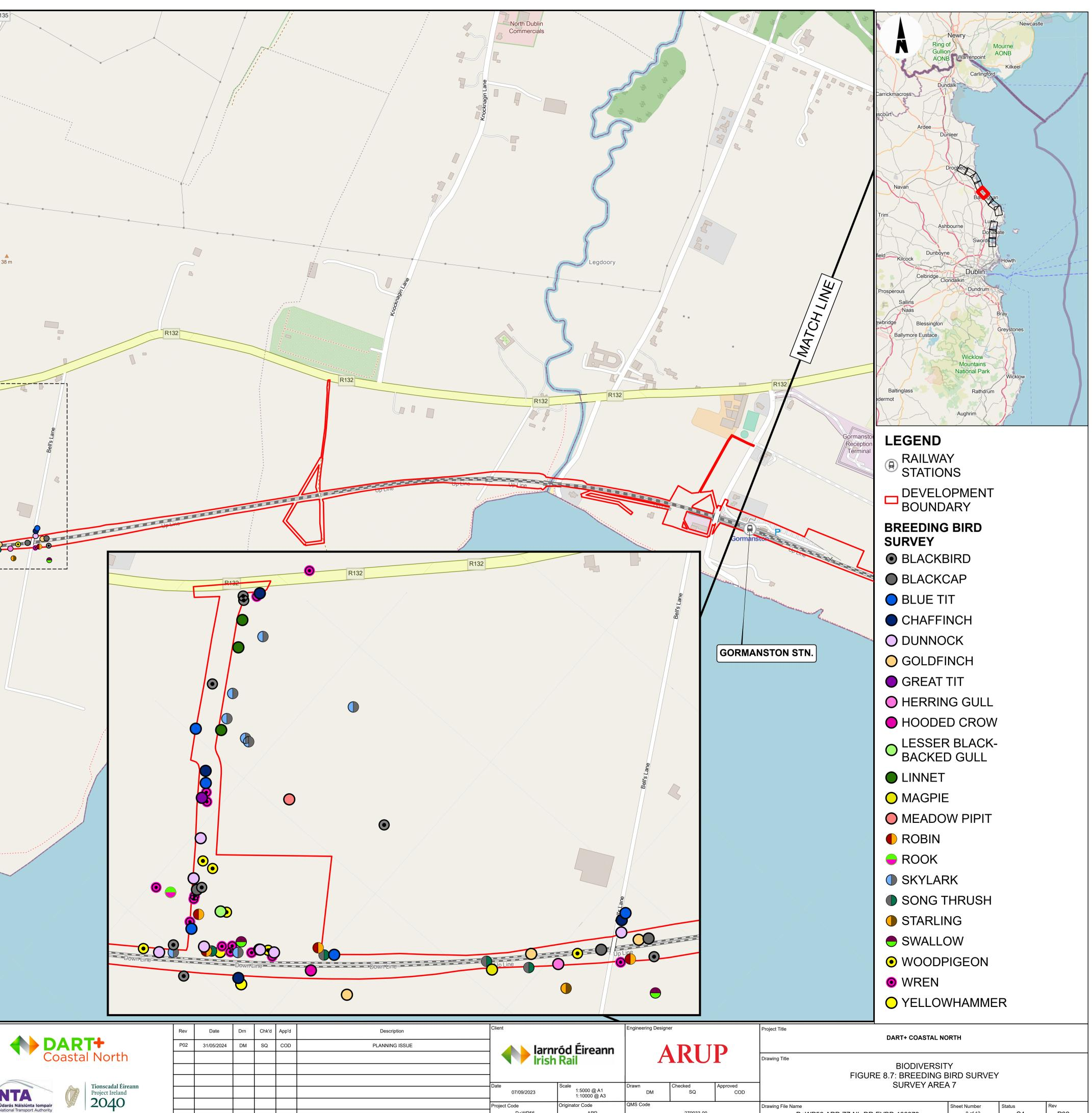
1:5000 @ A1 1:10000 @ A3

ARP

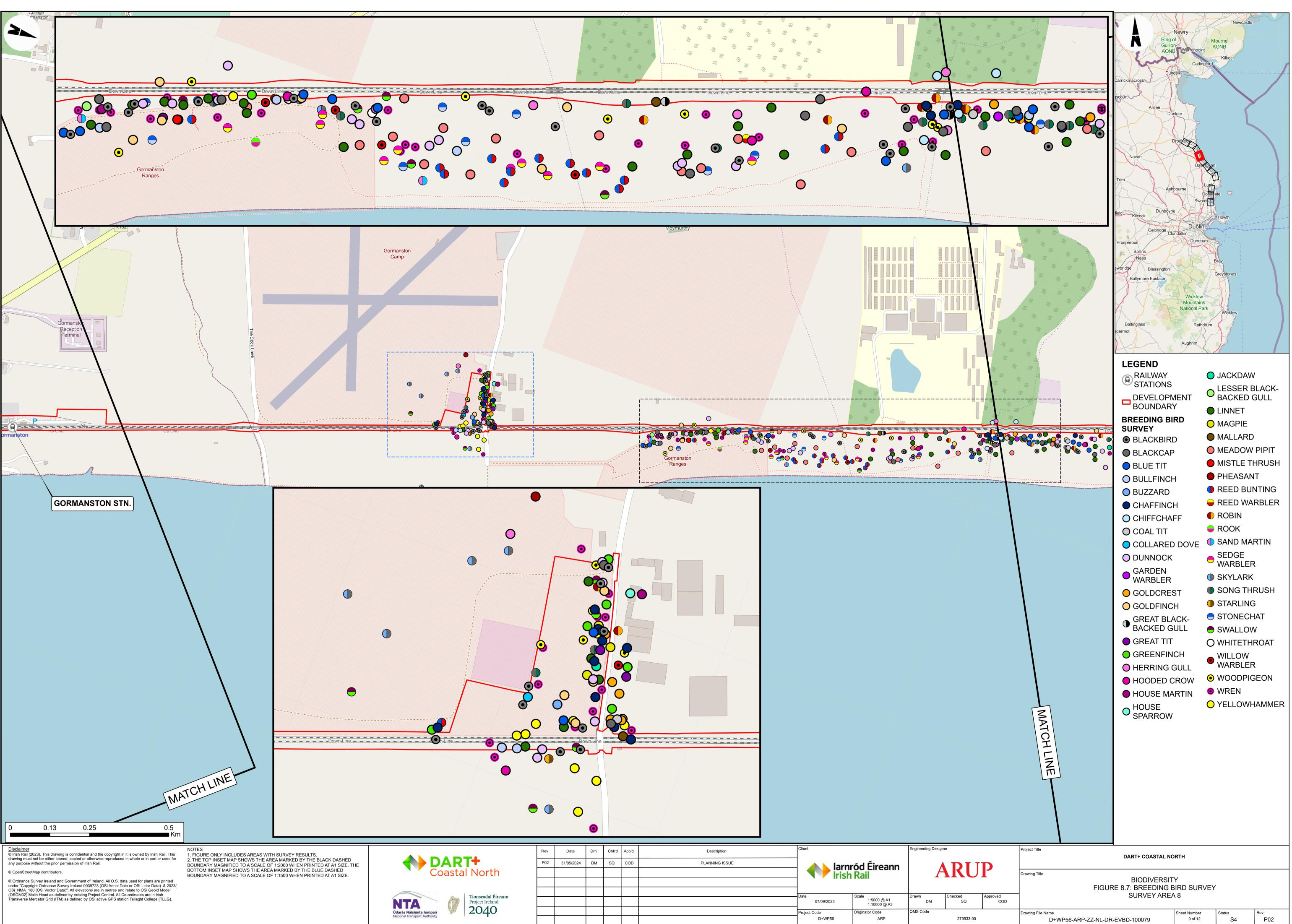
Originator Code

		Gullion AONB Warrenpoint Carlingford Dundalk Carrickmacross scourt Ardee Dunleer Drogledt Navan Trim Ashbourne Celbridge Dunboyne Celbridge Dunboyne Dublin Sallins Naas Bessingto	Newcastle NoVIR Kilkeel Howth Bray Greystones Wicklow	
	Project Title	DART+ COASTAL NORTH		
RUP	Drawing Title	BIODIVERSITY E 8.7: BREEDING BIRD SURVEY SURVEY AREA 6	,	
SQ COD 279933-00	Drawing File Name D+WP56-ARP-ZZ-NL-DR-	EVBD-100077 Sheet Number 7 of 12	Status S4	Rev P02



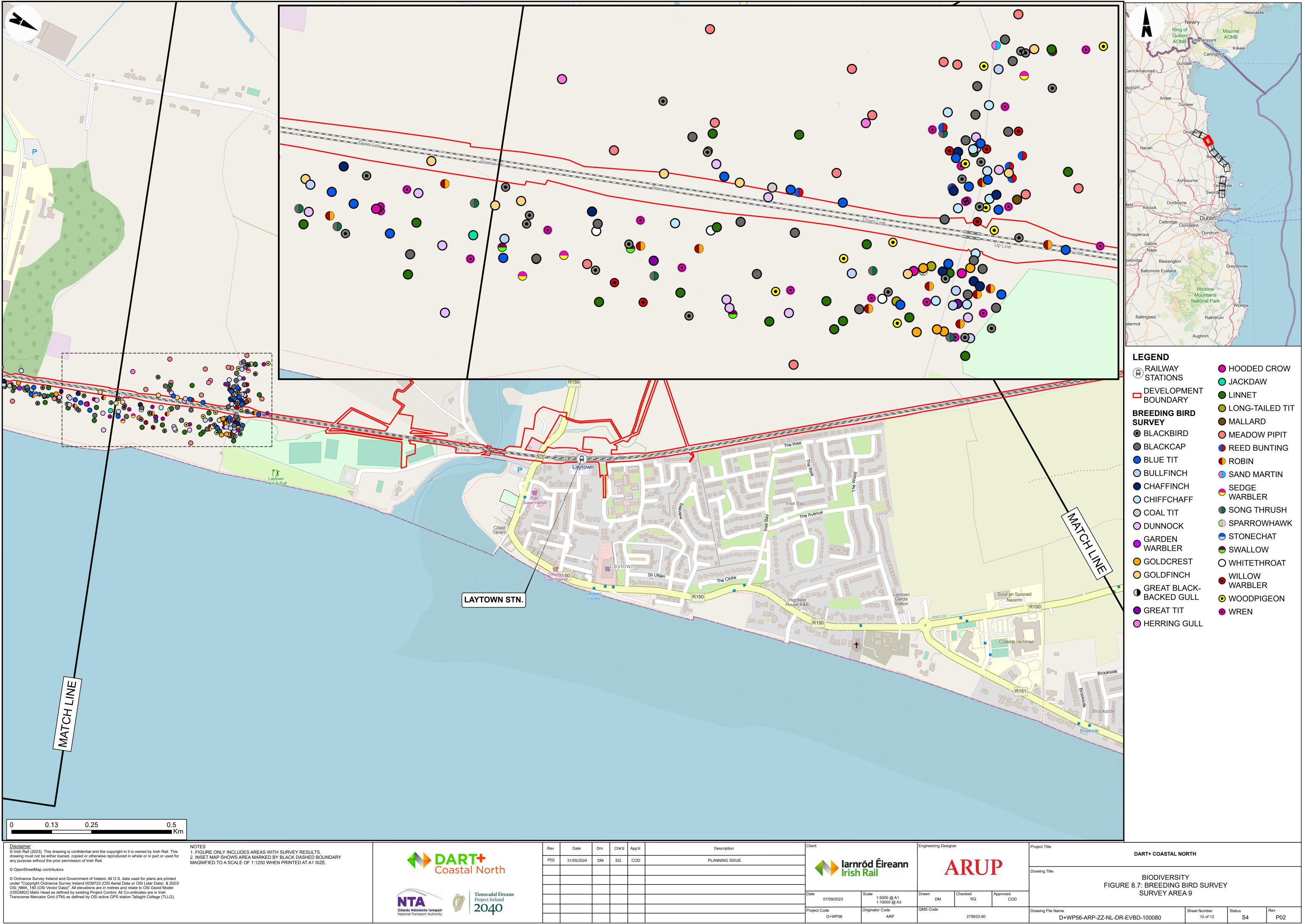


th	P02	31/05/2024	DM	SQ	COD	PLANNING ISSUE	Iarn Irish	ARU		
al Éireann eland							Date 07/09/2023	Scale 1:5000 @ A1 1:10000 @ A3	Drawn DM	Checked SQ
.0							Project Code D+WP56	Originator Code ARP	QMS Code	279933-00



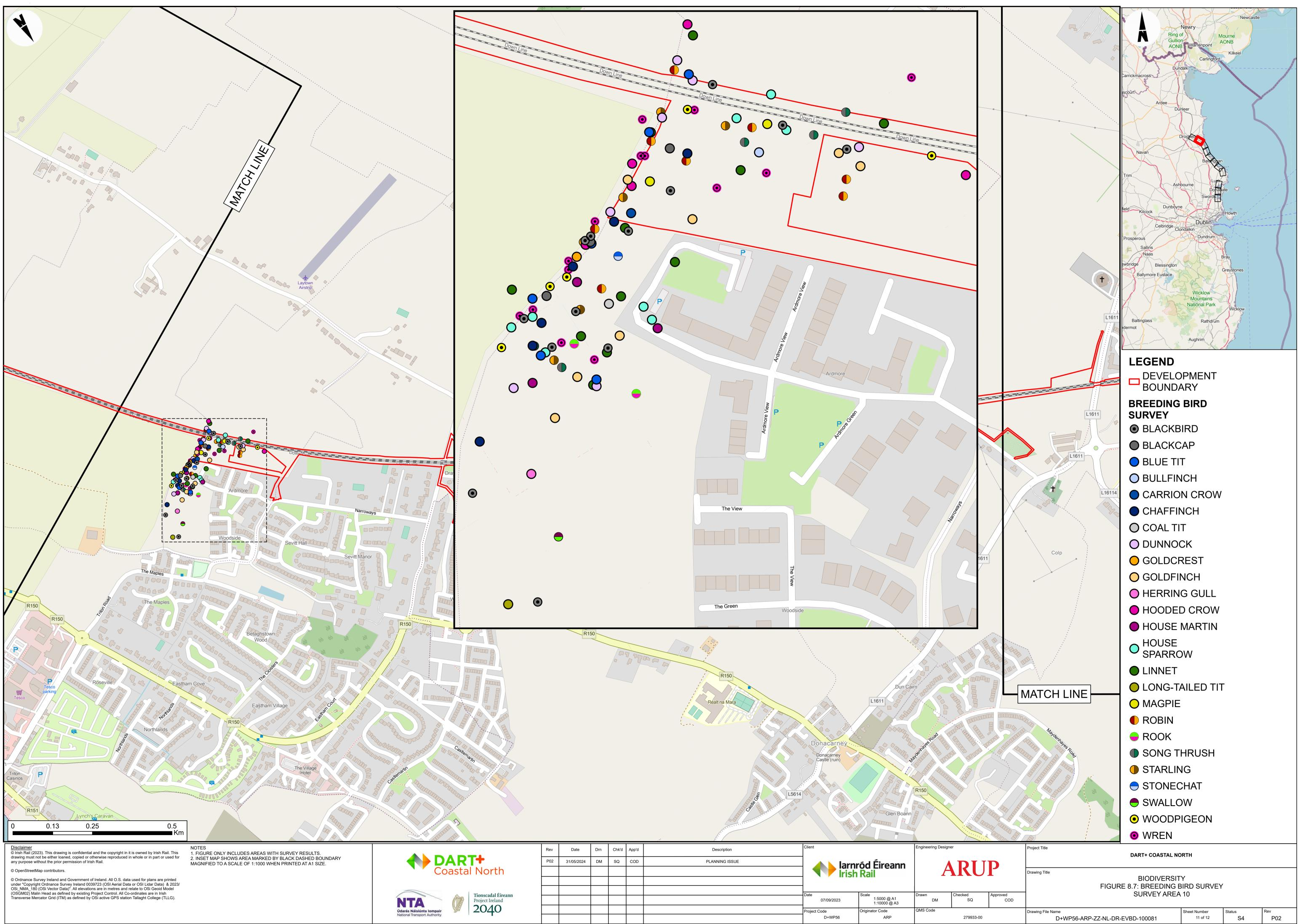
ionscadal Éirean
oject Ireland
2040

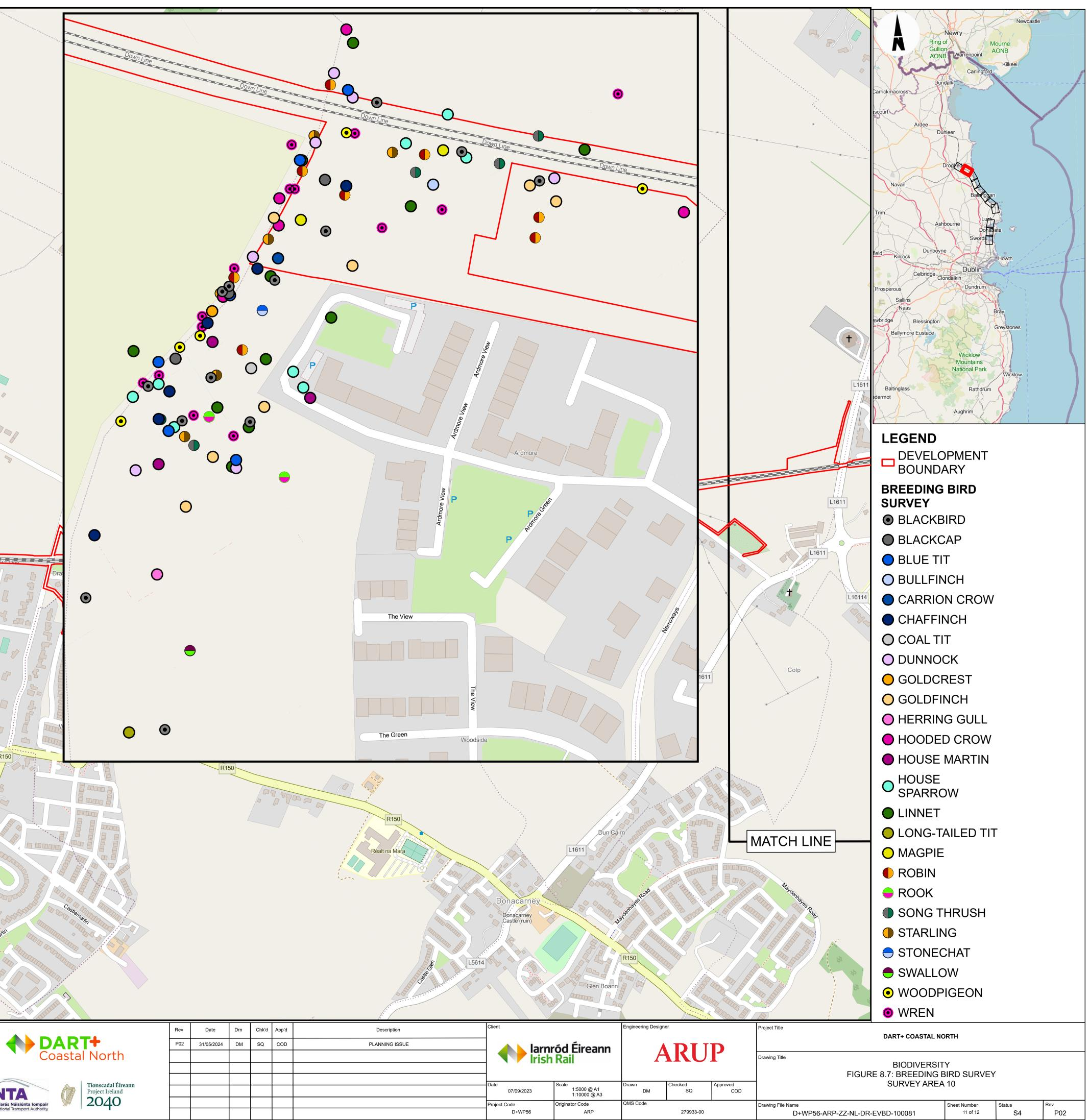
 31/05/2024	DM	SQ	COD	PLANNING ISSUE	larnród Éireann Irish Rail		A	RU	U	
					Date 07/09/2023	Scale 1:5000 @ A1 1:10000 @ A3	Drawn DM	Checked SQ	7	
					Project Code D+WP56	Originator Code ARP	QMS Code	279933-00		

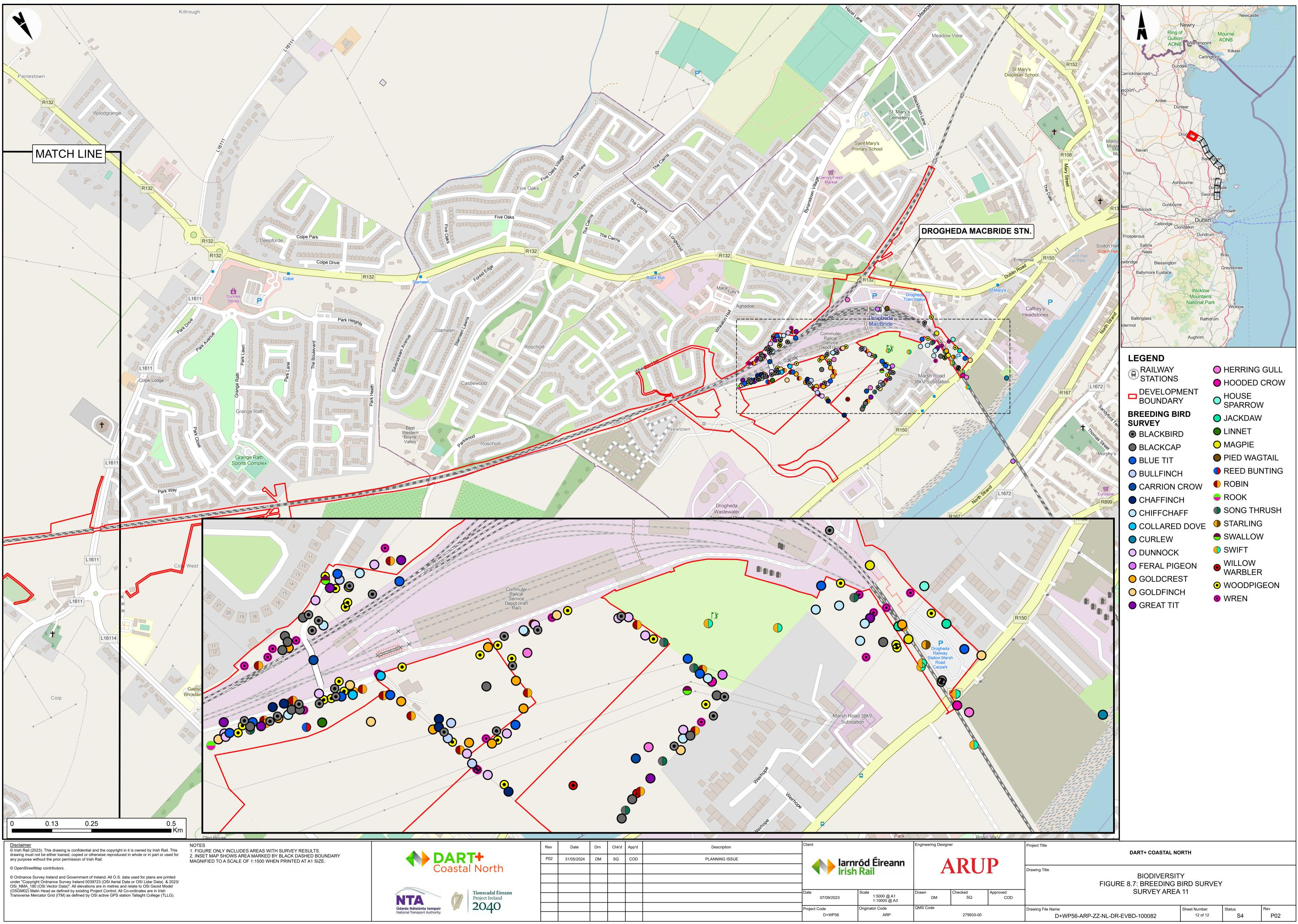




	Rev	Date	Drn	Chk'd	App'd	Description	Client		Engineering Designe	er
•	P02	31/05/2024	DM	SQ	COD	PLANNING ISSUE	A Larpród Éireann		Iarnród Éireann	
lorth							l Tish			
nscadal Éireann ject Ireland 040							Date	Scale	Drawn	Checked
							07/09/2023	1:5000 @ A1 1:10000 @ A3	DM	SQ
							Project Code	Originator Code	QMS Code	
							D+WP56	ARP		279933-00









•	P02	31/05/2024	DM	SQ	COD	PLANNING ISSUE	A Larn	ARU		
orth							- A larnród Éireann Irish Rail			
1.1.6'							Data	Capita	Drawn	Checked
s cadal Éireann ect Ireland							Date 07/09/2023	Scale 1:5000 @ A1 1:10000 @ A3	Drawn DM	SQ
040							Project Code	Originator Code	QMS Code	
							D+WP56	ARP		279933-00